

desert conservation PROGRAM respect, protect and enjoy our desert!

GIS UPDATE

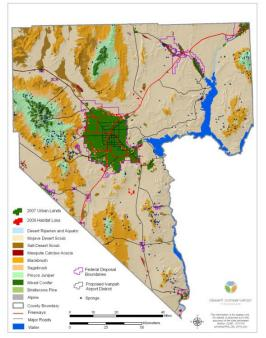
August 10, 2010

Lee Bice Larry Mata



Presentation Overview

- Past Problems and Review of Project Data
- Status of Current GIS Data
- Current GIS Support and Applications
- Future GIS Applications
 - OpenWeb/Door Application





PROGRAM respect, protect and enjoy our desert!

Past Problems and Review of Project Data

- Delivery of data from agencies and contractors greatly improved
 - Conforming to Data Management Plan Guidelines (Metadata/Projections/Attributes)
 - Projects now required to provide preliminary and annual data deliveries prior to final delivery
- Older datasets have gone through QA/QC and documented with metadata
- Remote Sensing data is large and difficult to organize



- GIS integration into Geodatabases continues
- Data formats and contractor expertise varies and Remote Sensing is large and still difficult to organize
- Currently DCP data size is ~ 85gb
 - ~40gb of project data
 - Remote sensing data
 - Ancillary and reference data
 - County data, permit amendment data, plots





desert conservation

respect, protect and enjoy our desert!

Current GIS Support and Applications

- Provide support to:
 - Ongoing DCP requirements
 - AMP products
 - Project management
 - Permit amendment
 - New project development
 - Rare Plant Survey
 - Desert Tortoise Surveys
 - Internal analysis Boulder City Conservation Easement
 - Property acquisitions review

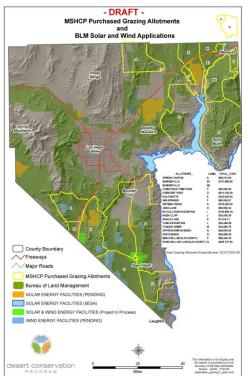




PROGRAM respect, protect and enjoy our desert!

Current GIS Support and Applications

- QA/QC of all DCP project data
 - ~53 active projects
- Continue data exchange with public/agencies
- Review county/agency projects
 - Energy ROW/Solar-Wind
 - Land use updates





Future GIS Applications

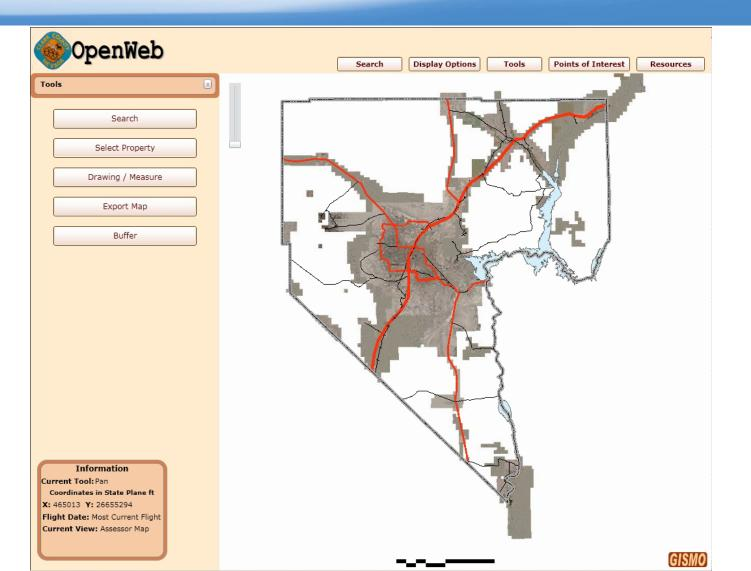
- Continual QA/QC of project data and update habitat models
- Continual data coordination with Nevada Natural Heritage Program
- Develop reserve unit custom land management tools
 - Signage, road designations, law enforcement, land exchanges, surveys, etc.
- OpenWeb/Door Application for BCCE



desert conservation

OpenWeb/Door Application

respect, protect and enjoy our desert!

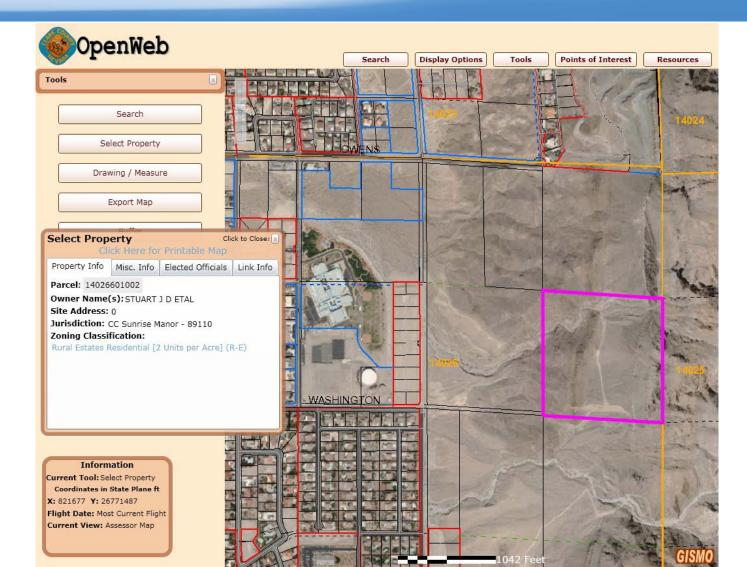




desert conservation

OpenWeb/Door Application

respect, protect and enjoy our desert!





the all

desert conservation PROGRAM

respect, protect and enjoy our desert!

Current GIS Support and Applications

Questions?